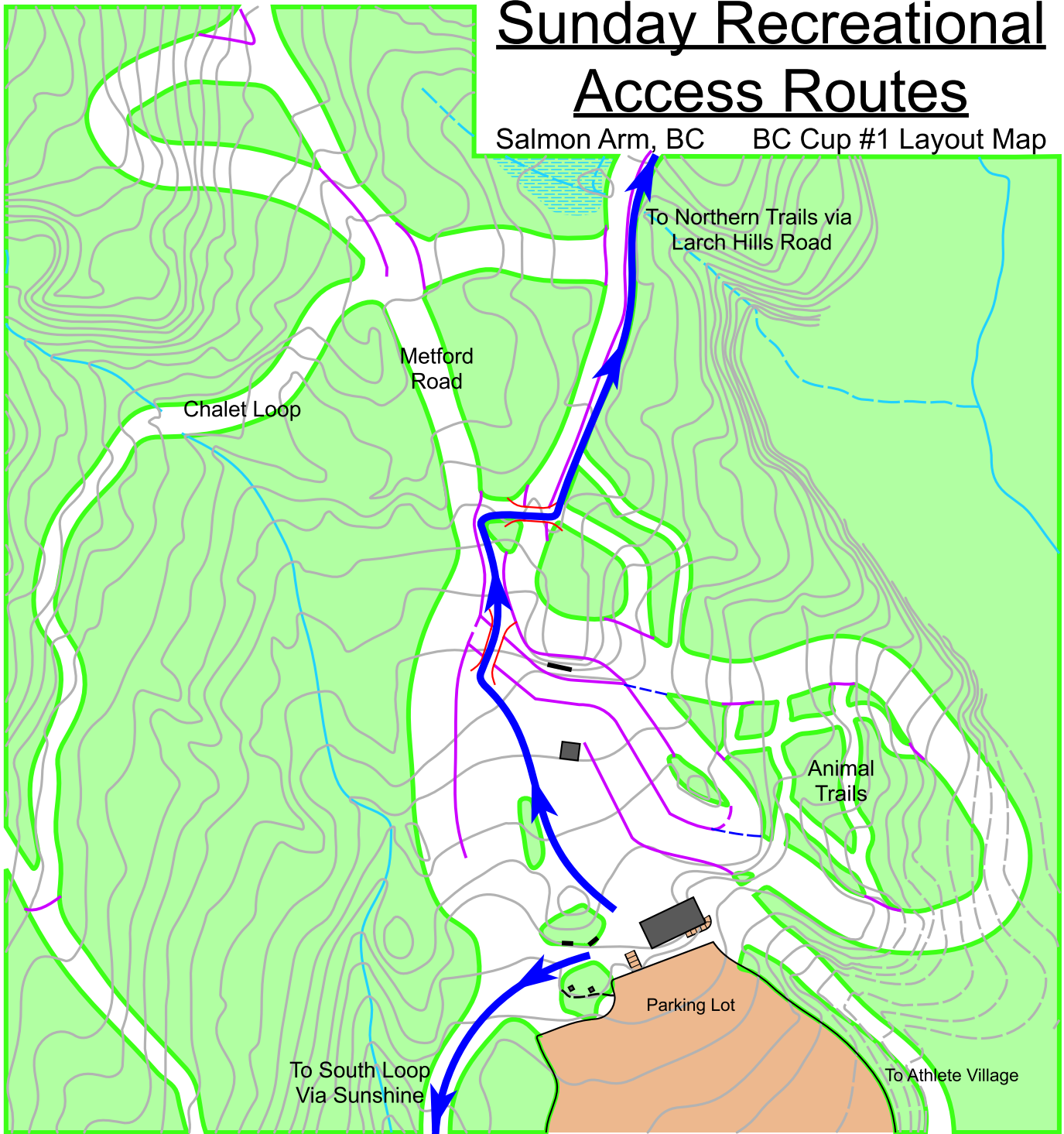










Sunday Recreational Access Routes

Salmon Arm, BC BC Cup #1 Layout Map



Legend

PLEASE OBEY ALL COURSE MARSHALS

-  Parking Lot
-  Chalet/Timing Buildin
-  Forested Area
-  Trail/Stadium/Groomed Area
-  Permanant V-Boards/Fencing
-  Public Access to Non-Race Trails
-  Contour
-  Race Trail Crossing



Map Scale - 1:2000 1 Meter Contours

Mapping: David Bakker